

FORT MOX

COMPATIBLE USE IMPLEMENTATION PLAN

STAKEHOLDER MEETING



PRESENTATION AGENDA

Welcome & Introductions

Introduction

Housing Next Steps

Conservation Next Steps

Policy Next Steps

Conclusion

Adjournment



IMPORTANCE OF PROMOTING COMPATIBLE LAND USE

1

NATIONAL DEFENSE 2

ECONOMIC IMPACT

3

SUPPORT OF KNOX'S MISSIONS 4

PUBLIC SAFETY

COMPATIBLITY FACTORS








DRONES



SPECTRUM FREQUENCY



LASERS



COMMUNICATIONS



LAND USE



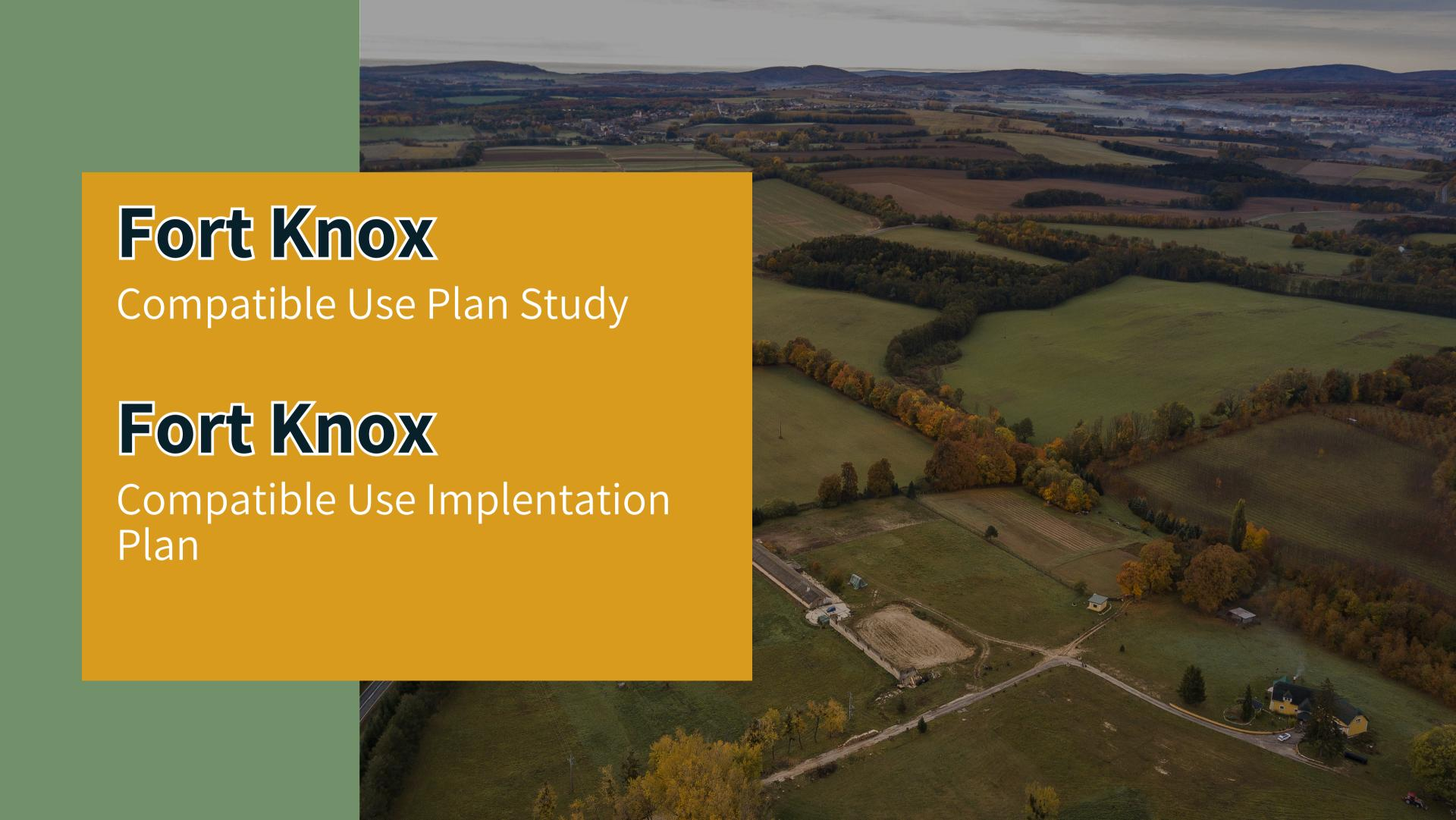
LIGHT/GLARE

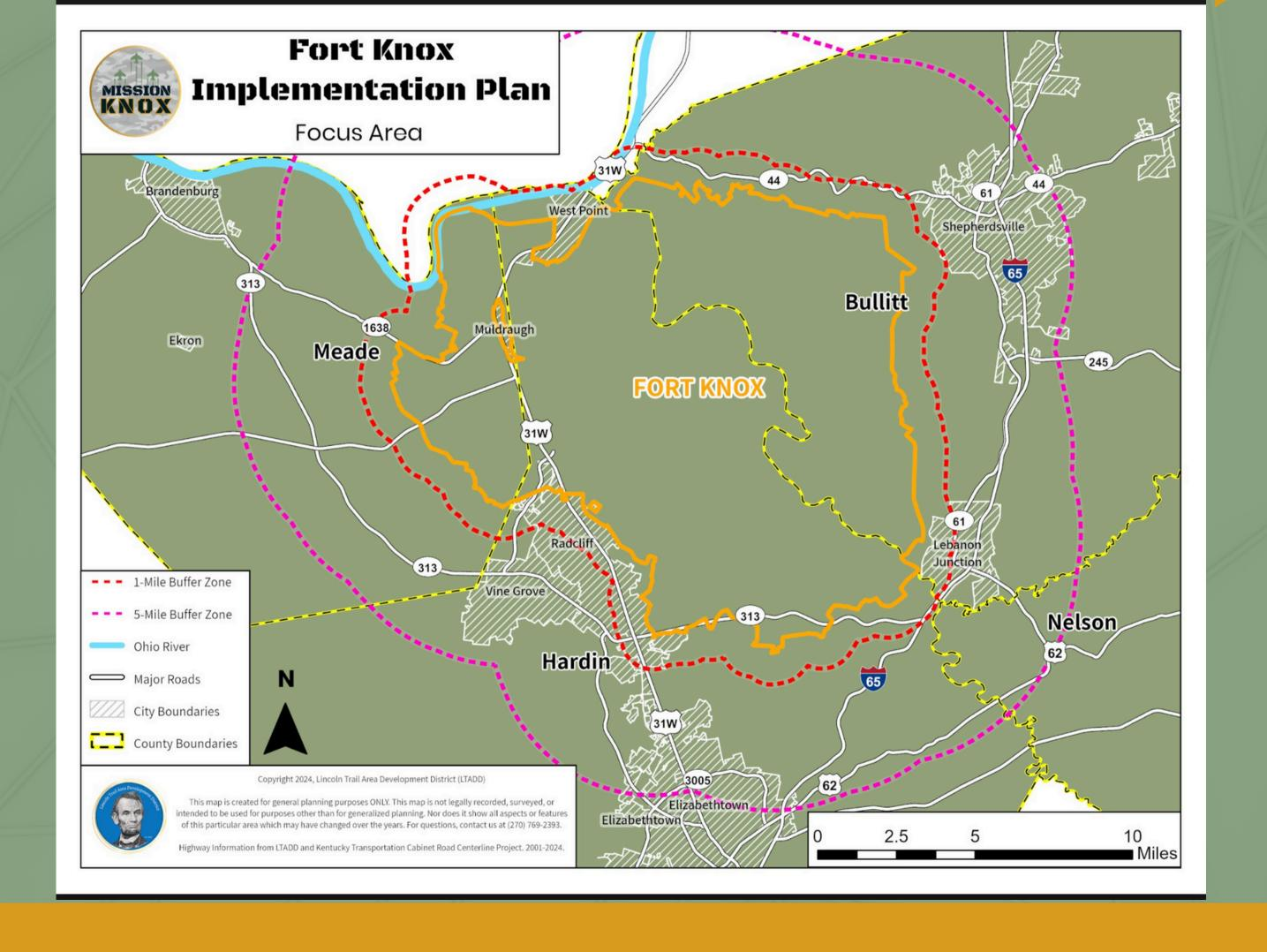


NOISE/VIBRATION



VERTICAL OBSTRUCTIONS (VO)





MILITARY/ COMMUNITY PLANNING

Step 1: Evaluate Military Presence

Step 2: Engagement & Coordination

Step 3: Identify Challenges & Areas of Concern

Step 4: Establish Policy Framework

Step 5: Monitor & Maintain

RECOMMENDATIONS

Goal#	Category	Timeline	Recommendation	Kentucky State/Agencies	Local Governments/ Agencies	Fort Knox
1	Enhance ongoing communication & coordination among the Commonwealth of Kentucky, local communities, and Fort Knox.					
R1.1	Regional	М	Conduct a housing market analysis within the CUP Study Area.		✓	
R1.2	Regional	S	Form coalition group to meet on regular basis to review issues with respect to compatible use.		✓	~
R1.3	Regional	М	Revisit or create new inter-local agreements regarding emergency response to natural or man-made hazards.		<	\checkmark
R1.4	Regional	s	Access to Fort Knox Management Plans			✓
R1.5	Regional	0	Expand or create separate Fort Knox Community Information Exchange (CIE) to topics and issues that "cross the fence".			\checkmark
R1.6	Regional	М	Work with local builders and developers to understand and include materials with STC Ratings to provide noise attentuation in areas of increased risk of exposure.		✓	
R1.7	Regional	L	Create or adopt standardized GIS mapping standards for consistency across datasets with regards to parcels, zoning, land use, structure points, and boundary records.		✓	
R1.8	Regional	o/s	Create education components with regard to the use of lasers and drones. Publish through website, local media, and make available to education facilities.			
R1.9	Local	М	Add notice to construction permitting process to make applicants aware of proximity to active military installations and the various issues that might entail.		<	
R1.10	Regional	L	Create standardized compliant and response forms and a clearing house to compile data in order to track and facilitate appropriate entity to respond to issue. (noise, enchroachment, overflights, pollution).			✓
R1.11	Local	L	Create online building permit tracking database to facilitate understanding of growth and potential issues.		~	
R1.12	Local	s, o	Establish MOU's between Planning Organizations and Fort Knox.		>	~
R1.13	Regional	М	Create a one-stop online website for information regarding Compatible Use.		✓	
R1.14	State/Regional	L	Review options to highlight military training issues on real estate disclosure forms.		✓	



HOUSING RECOMMENDATIONS

Update Zoning Regulations and Limit Barriers to Development, While Mitigating Encroachment

Support and Promote Off-Site Construction

Create Build Ready Lots

Talk to Your Legislators

Figure I-12: Map of Three Proposed Bus Routes Fort Knox 0 0.5 1 Visitors Center Radcliff Radcliff Ollie's / City Hall Park & Ride Radcliff Vineland Carriage Homes Brandy Chase Vine Apartments (1500) Grove Vine Grove Baptist Health Urgent Care City Hall 313 Gateway Crossings Lincoln Trail Behavioral Health Rural King 220 31W Dixie Highway 1600 Shopping Plaza Cool Springs Shopping Center Towne Mall / Walmart 62 Hardin County Gov't Center Elizabethtown Baptist Health Kroger / Dolphin Dr. Hardin County Elizabethtown City Hall ECTC KY Career Warm Blessings Center Dollar Industrial e Elizabethtown Park & Ride · Radcliff/Vine Grove Bus Stop Radcliff/Vine Grove Circulator Elizabethtown Bus Stop Elizabethtown Circulator Connector Bus Stop Fort Knox/Etown Connector Transfer Point



CONSERVATION RECOMMENDATIONS

Identify Priority Areas

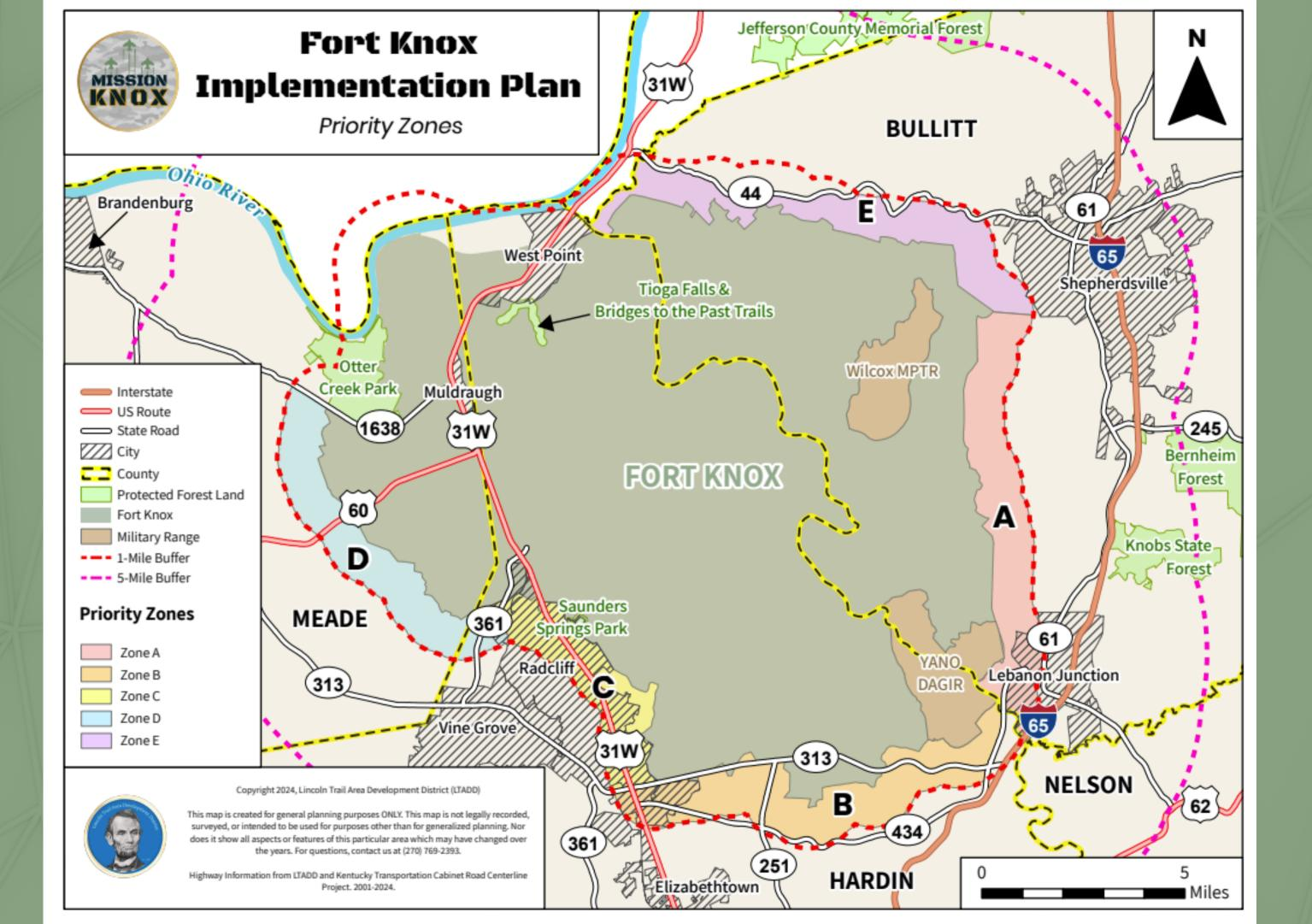
Develop a Consortium of Partners

Renew REPI Agreement

Secure State and Federal Funding

Contract with an Eligible Entity

Sentinel Landscape Status





Memorandum of Understanding

Expand on the existing coordination and communication efforts to strengthen the relationship between Fort Knox and the community.

Expand upon land development regulation and military compatibility provisions.

Step 1: Decide on Goals

Step 2: Negotiate and Agree on Terms

Step 3: Secure Formal Approvals

Step 4: Periodic Review



PLANNING NOTIFICATION

City/County agrees to:

- Designate a single POC to interact with Fort Knox
 Submit Information to Fort Knox
- Submit for review and comment within a 3-mile buffer of Fort Knox
- Consider Army comments
- 5) Participate in Semi-Annual Compatible Use Meetings with Fort Knox 6) Include Fort Knox in the distribution of meeting agendas

Fort Knox agrees to:

- Submit information to city & county Representatives
 Submit to city and county representatives for review
 Submit for review and comment within a 3-mile buffer of Fort Knox
 Make information on Compatible Use Plan Study recommendations and strategies readily available to the public



REAL-ESTATE DISCLOSURES

Review options to highlight the adverse effects of military training issues on real-estate disclosure forms.

Step 1: Identify parameters for Disclosure

Step 2:Educate the Public

Step 3: Implement Disclosure Policy

Step 4: Maintenance

HKAR Disclosure

"This property may be located near a military installation and may be affected by high noise or air installation compatible use zones or other operations. Information relating to high noise and compatible use zones is available in the most recent Air Installation Compatible Use Zone Study or Joint Land Use Study prepared for military installation and may be accessed on the Internet website of the military installation and of the county and any municipality in which the military installation is located."



STATE LEVEL GUIDEBOOK:

Military/Community Compatibility

COMMUNITY
GUIDE TO
COMPATIBILITY

2

TECHNICAL
GUIDE TO
COMPATIBILITY

3

IMPLEMENTATION TOOLKIT

4

CASE STUDIES

Compatibility Website

Create a one-stop online website for information regarding compatible use.

Provides the military and communities surrounding Fort Knox with an overview of and ready to use resources for compatible use, including communication and coordination guidance, best practices, and support for promoting compatible development in their communities and regions.

Supports strategies by which military installations can better understand and consider the impact that their operations have on neighboring jurisdictions.

Recognizes the economic impact from Fort Knox's and encourages a coordinated approach to support military operations and compatible land use between Fort Knox installations and its surrounding communities.

COMPREHENSIVE PLANS

Modify Comprehensive Plans to acknowledge the concepts of Compatible Use and cooperation with Fort Knox on future land use planning.

(1)

ECONOMIC DEVELOPMENT OPPORTUNITIES

2

LAND USE ISSUES

3

INTER-GOVERNMENTAL ISSUES 4

ENVIRONMENTAL PROTECTION

5

REGIONAL IDENTITY

LIGHTING & GLARE CONTROLS

Step 1: Identify Sources of Light & Glare

Step 2: Awareness & Education

Step 3: Draft Language

Step 4: Incorporate Standards into Zoning Code

SAMPLE LIGHTING ORDINANCE

Purpose Applicability Lighting Systems Standards for Approval Non-Conforming Uses Submittal Requirements



MILITARY INFLUENCE AREA OVERLAY DISTRICT

Step 1: Prepare the Draft Military Overlay

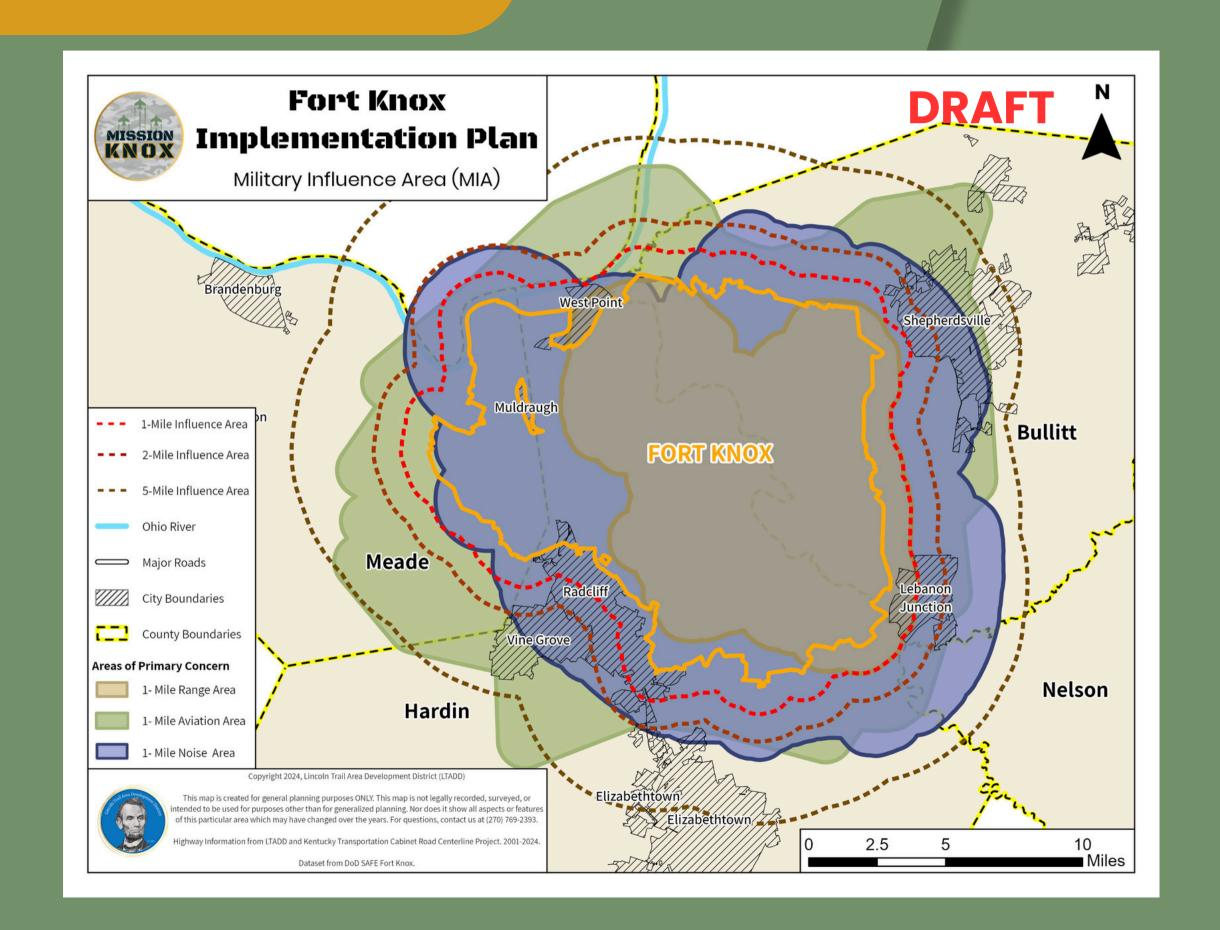
Step 2: Initiate Environmental Review

Step 3: Prepare for Public Hearing(s)

Step 4: Incorporate Military Overlay into Zoning Code



MILTIARY IFLUENCE AREA



REGIONAL PLANNING COUNCIL

Involve the installation in planning decisions and committees. Seek regular input from the installation for technical assistance (e.g. code update, land use plan updates, and development review processes.

Purpose

Membership

Responsibilities

Technical Advisory Committee

Policy Committee





CONTACT ME:

If there are any additional questions or comments, please feel free to reach out:



270.982.5269



mollie@ltadd.org



www.ltadd.org; www.missionknox.com



750 S. Provident Way Elizabethtown, KY 42701

